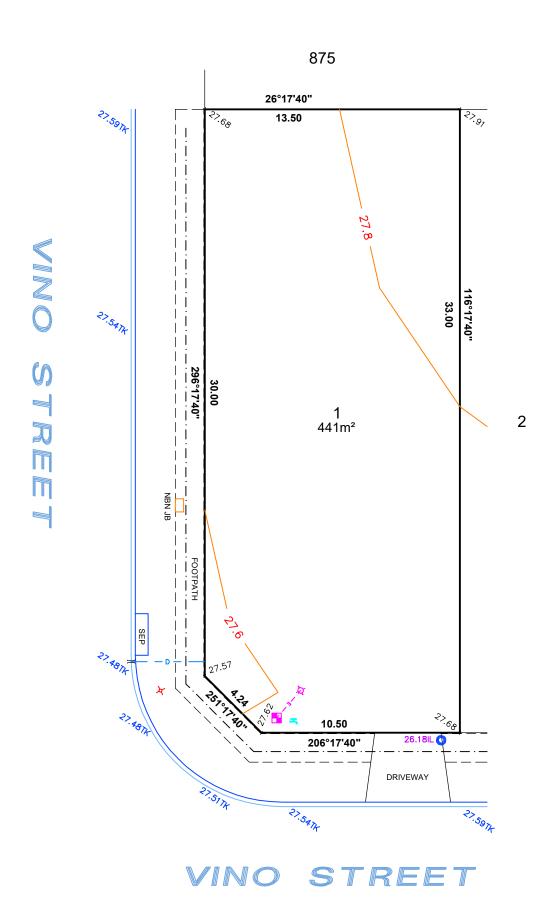
IMPORTANT
SERVICE AND DRIVEWAY LOCATIONS
ARE APPROXIMATE. ANY CHANGES WILL
BE AT THE PURCHASERS EXPENSE.
PURCHASER:
PURCHASER:
DATE:

DATE:

1:200

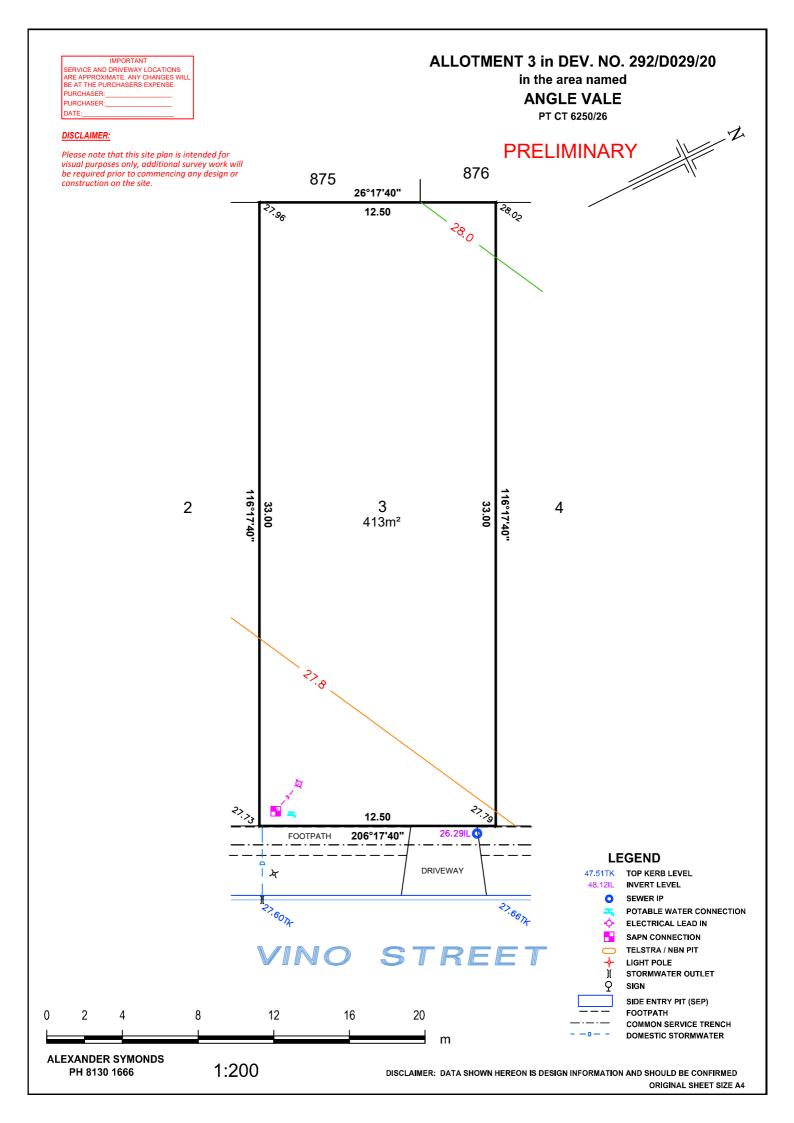
ALLOTMENT 1 in DEV. NO.292/D029/20
in the area named
ANGLE VALE
PT CT 6250/26

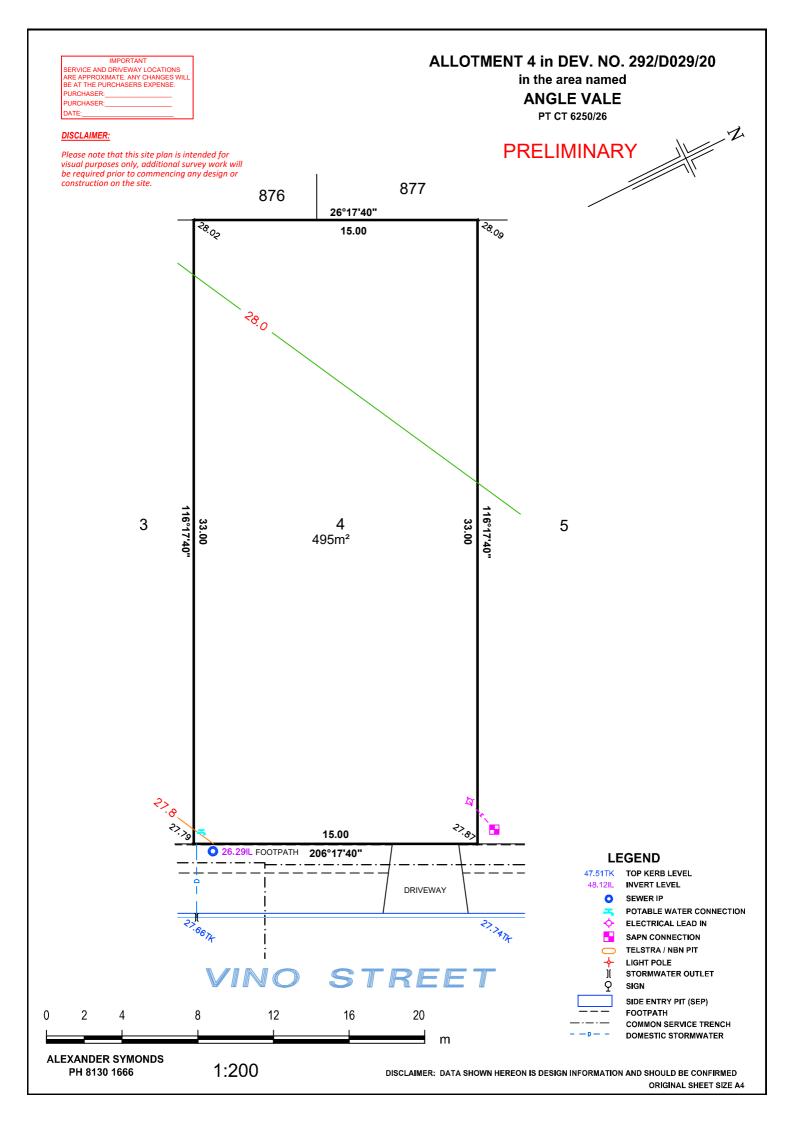


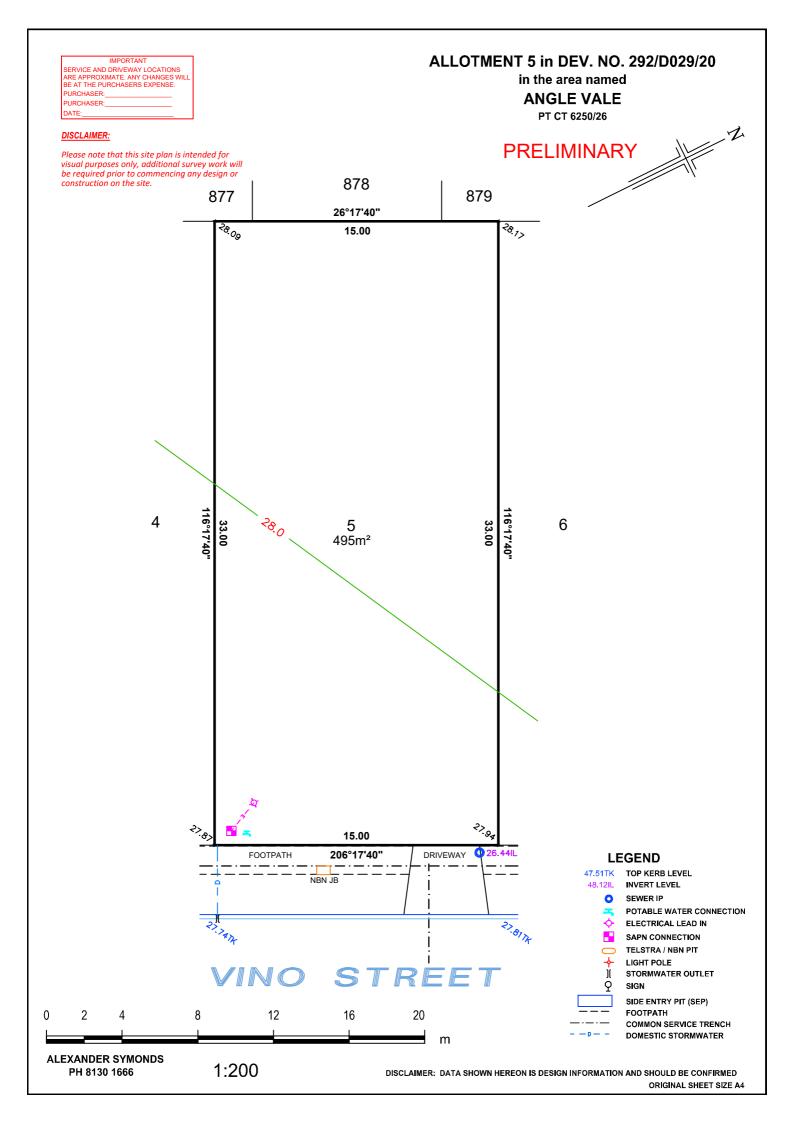




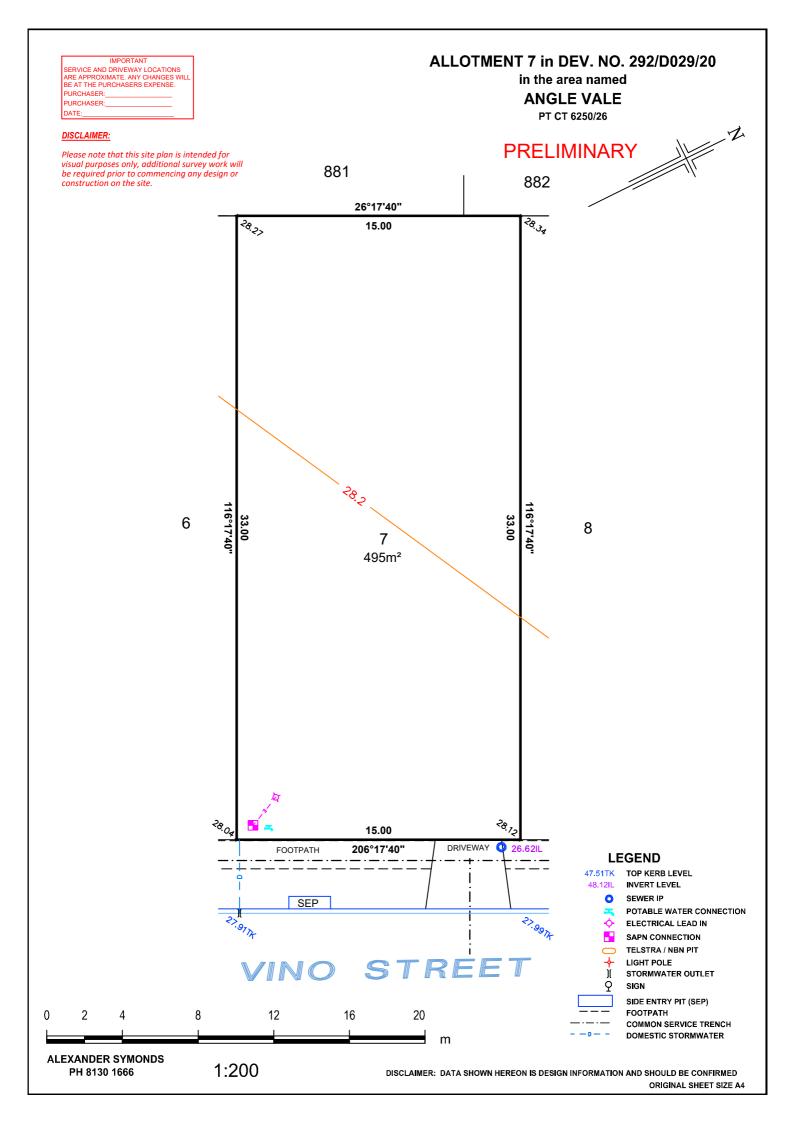
**ALLOTMENT 2 in DEV. NO. 292/D029/20** IMPORTANT
SERVICE AND DRIVEWAY LOCATIONS
ARE APPROXIMATE. ANY CHANGES WILL
BE AT THE PURCHASERS EXPENSE. in the area named **ANGLE VALE** PURCHASER: PT CT 6250/26 DISCLAIMER: **PRELIMINARY** Please note that this site plan is intended for visual purposes only, additional survey work will be required prior to commencing any design or 875 construction on the site. 26°17'40" (<del>2)</del>.96 ₹><sub>.97</sub> 10.00 |16°17'40" 33.00 1 2 3 330m<sup>2</sup> ≥>,<sub>68</sub>1 10.00 **26.18**IL 206°17'40" FOOTPATH **LEGEND** 47.51TK TOP KERB LEVEL NBN JB DRIVEWAY INVERT LEVEL 48.12IL SEWER IP POTABLE WATER CONNECTION ELECTRICAL LEAD IN SAPN CONNECTION TELSTRA / NBN PIT LIGHT POLE STORMWATER OUTLET SIGN SIDE ENTRY PIT (SEP) 8 12 16 20 FOOTPATH COMMON SERVICE TRENCH DOMESTIC STORMWATER **ALEXANDER SYMONDS** 1:200 PH 8130 1666 DISCLAIMER: DATA SHOWN HEREON IS DESIGN INFORMATION AND SHOULD BE CONFIRMED ORIGINAL SHEET SIZE A4

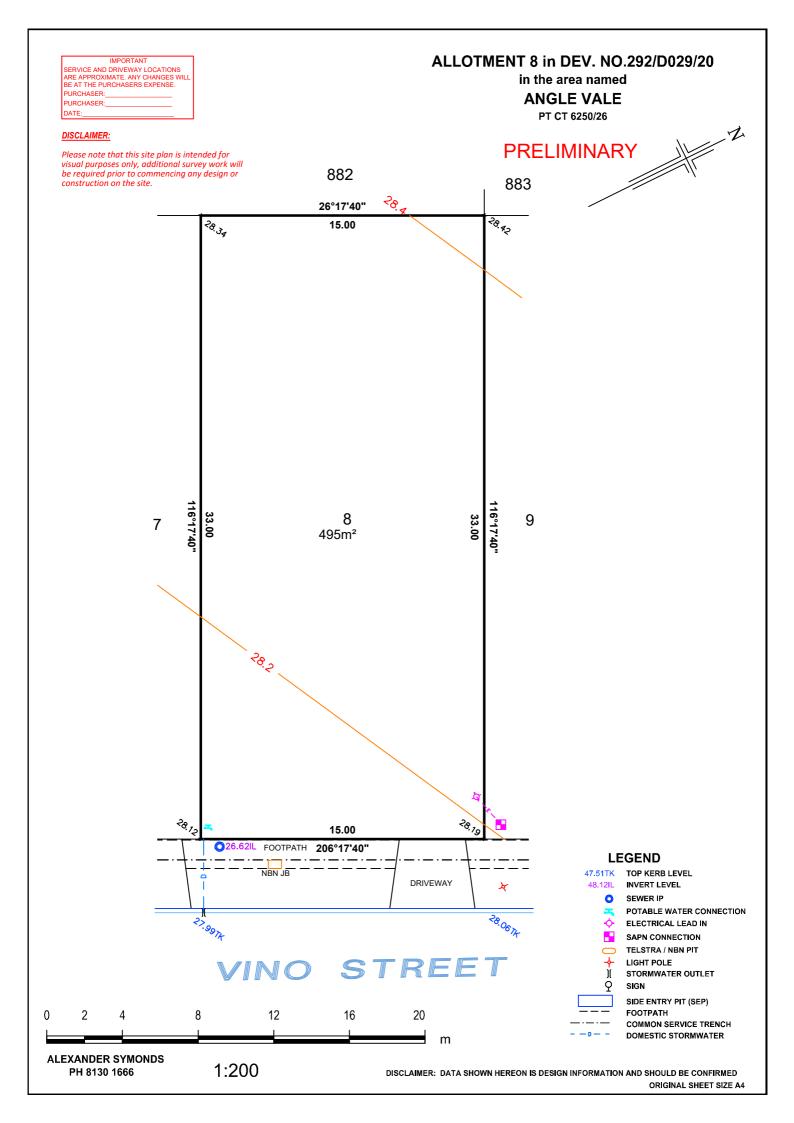


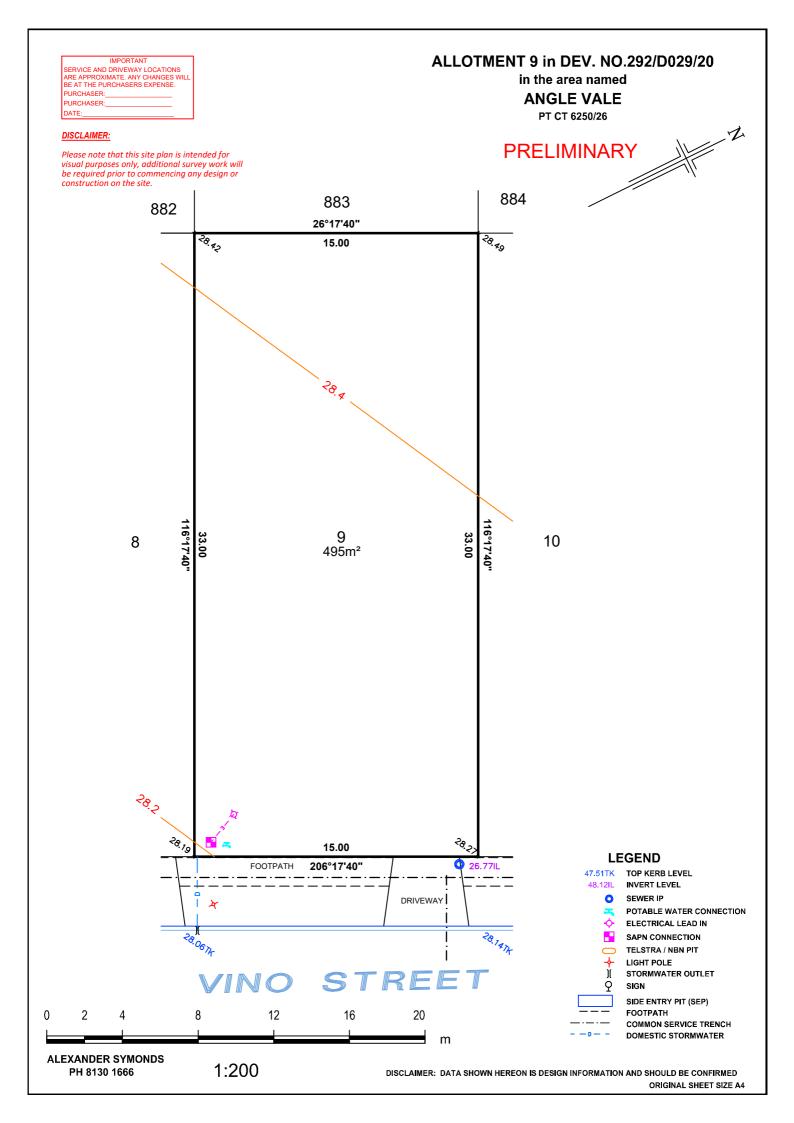




**ALLOTMENT 6 in DEV. NO. 292/D029/20** IMPORTAINT
SERVICE AND DRIVEWAY LOCATIONS
ARE APPROXIMATE. ANY CHANGES WILL
BE AT THE PURCHASERS EXPENSE. in the area named **ANGLE VALE** PURCHASER: PT CT 6250/26 DISCLAIMER: **PRELIMINARY** Please note that this site plan is intended for visual purposes only, additional survey work will be required prior to commencing any design or construction on the site. 880 879 881 26°17'40" ₹8,2> ₹8.1> 20.00 ₹9,2 33.00 116°17'40" 6 7 5 660m<sup>2</sup> 58°0 ₹>,<sub>04</sub> 20.00 **LEGEND** O 26.44IL FOOTPATH 206°17'40" 47.51TK TOP KERB LEVEL INVERT LEVEL 48.12IL SEWER IP DRIVEWAY POTABLE WATER CONNECTION ELECTRICAL LEAD IN 2>,917<sub>4</sub> SAPN CONNECTION TELSTRA / NBN PIT LIGHT POLE STORMWATER OUTLET SIGN SIDE ENTRY PIT (SEP) 8 12 16 20 FOOTPATH COMMON SERVICE TRENCH DOMESTIC STORMWATER **ALEXANDER SYMONDS** 1:200 PH 8130 1666 DISCLAIMER: DATA SHOWN HEREON IS DESIGN INFORMATION AND SHOULD BE CONFIRMED ORIGINAL SHEET SIZE A4







IMPORTANT
SERVICE AND DRIVEWAY LOCATIONS
ARE APPROXIMATE. ANY CHANGES WILL
BE AT THE PURCHASERS EXPENSE.
PURCHASER:
PURCHASER:
DATE:

# ALLOTMENT 38 in DEV. NO. 292/D029/20 in the area named

IN the area named
ANGLE VALE

PT CT 6250/26

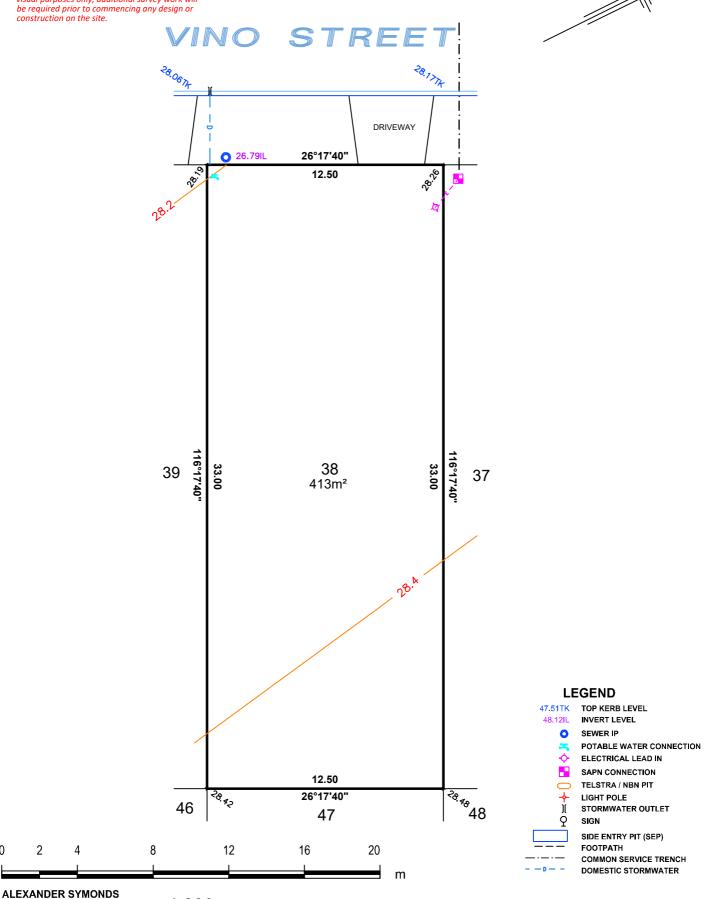
#### **DISCLAIMER:**

Please note that this site plan is intended for visual purposes only, additional survey work will be required prior to commencing any design or



DISCLAIMER: DATA SHOWN HEREON IS DESIGN INFORMATION AND SHOULD BE CONFIRMED

ORIGINAL SHEET SIZE A4



1:200

PH 8130 1666

**ALLOTMENT 39 in DEV. NO.292/D029/20** IMPORTANT
SERVICE AND DRIVEWAY LOCATIONS
ARE APPROXIMATE. ANY CHANGES WILL
BE AT THE PURCHASERS EXPENSE. in the area named **ANGLE VALE** PURCHASER: PT CT 6250/26 DISCLAIMER: **PRELIMINARY** Please note that this site plan is intended for visual purposes only, additional survey work will be required prior to commencing any design or construction on the site. STREE DRIVEWAY NBN JB 26°17'40" 26.79IL 18.50 &., √, 116°17'40' 116°17'40" 33.00 39 40 38 611m<sup>2</sup> **LEGEND** 47.51TK TOP KERB LEVEL INVERT LEVEL 48.12IL SEWER IP POTABLE WATER CONNECTION ELECTRICAL LEAD IN 18.50 SAPN CONNECTION ₹<sub>8.33</sub> ₹8.<sub>42</sub> TELSTRA / NBN PIT 26°17'40" LIGHT POLE 45 STORMWATER OUTLET 46 SIGN SIDE ENTRY PIT (SEP) 8 12 16 20 FOOTPATH COMMON SERVICE TRENCH DOMESTIC STORMWATER **ALEXANDER SYMONDS** 1:200 PH 8130 1666 DISCLAIMER: DATA SHOWN HEREON IS DESIGN INFORMATION AND SHOULD BE CONFIRMED ORIGINAL SHEET SIZE A4

## **ALLOTMENT 40 in DEV. NO. 292/D029/20** SERVICE AND DRIVEWAY LOCATIONS ARE APPROXIMATE. ANY CHANGES WILL BE AT THE PURCHASERS EXPENSE. in the area named **ANGLE VALE** PURCHASER: PT CT 6250/26 **DISCLAIMER: PRELIMINARY** Please note that this site plan is intended for visual purposes only, additional survey work will be required prior to commencing any design or construction on the site. REE 28.01 /k SEP DRIVEWAY ₹8.06 26°17'40" 9.00 ø 40 39 2014 297m<sup>2</sup> 116°17'40' 33.00 **LEGEND** 47.51TK TOP KERB LEVEL INVERT LEVEL 48.12IL SEWER IP POTABLE WATER CONNECTION ELECTRICAL LEAD IN SAPN CONNECTION 9.00 ~ ~ TELSTRA / NBN PIT ₹8,28 206°17'40" LIGHT POLE STORMWATER OUTLET SIGN 45 46 SIDE ENTRY PIT (SEP) FOOTPATH 2 8 12 16 20 COMMON SERVICE TRENCH DOMESTIC STORMWATER m **ALEXANDER SYMONDS** 1:200 PH 8130 1666 DISCLAIMER: DATA SHOWN HEREON IS DESIGN INFORMATION AND SHOULD BE CONFIRMED

ORIGINAL SHEET SIZE A4

ALLOTMENT 41 in DEV. NO. 292/D029/20 IMPORTANT
SERVICE AND DRIVEWAY LOCATIONS
ARE APPROXIMATE. ANY CHANGES WILL
BE AT THE PURCHASERS EXPENSE. in the area named **ANGLE VALE** PURCHASER: PT CT 6250/26 **DISCLAIMER: PRELIMINARY** Please note that this site plan is intended for visual purposes only, additional survey work will be required prior to commencing any design or construction on the site. 27.7974 DRIVEWAY NBN ELEC √26.61īL 26°17'40" ₹<sub>07</sub> 18.00 28.0 116°17'40" 41 2014 42 594m<sup>2</sup> 28.2 **LEGEND** 47.51TK TOP KERB LEVEL INVERT LEVEL 48.12IL SEWER IP POTABLE WATER CONNECTION 26°17'40" ELECTRICAL LEAD IN ₹8.<sub>15</sub> 18.00 SAPN CONNECTION TELSTRA / NBN PIT 44 LIGHT POLE 43 45 STORMWATER OUTLET SIGN SIDE ENTRY PIT (SEP) FOOTPATH 2 8 12 16 20 COMMON SERVICE TRENCH DOMESTIC STORMWATER **ALEXANDER SYMONDS** 1:200 PH 8130 1666 DISCLAIMER: DATA SHOWN HEREON IS DESIGN INFORMATION AND SHOULD BE CONFIRMED ORIGINAL SHEET SIZE A4

## SERVICE AND DRIVEWAY LOCATIONS ARE APPROXIMATE. ANY CHANGES WILL BE AT THE PURCHASERS EXPENSE. PURCHASER:

### **ALLOTMENT 42 in DEV. NO. 292/D029/20**

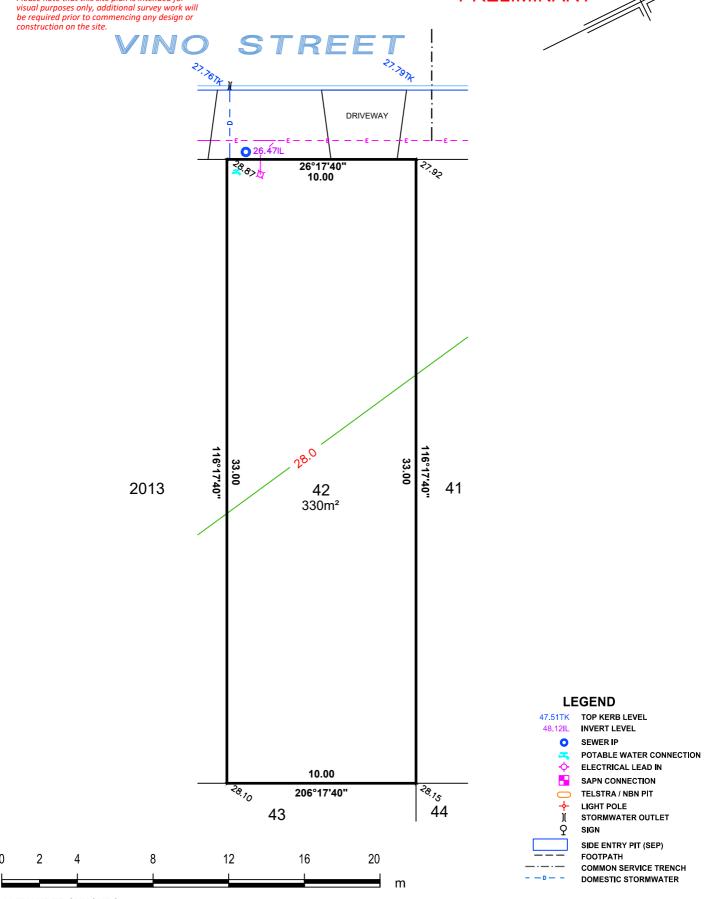
in the area named

**ANGLE VALE** PT CT 6250/26

#### **DISCLAIMER:**

Please note that this site plan is intended for visual purposes only, additional survey work will be required prior to commencing any design or





ALLOTMENT 2013 in DEV. NO. 292/D029/20 IMPORTANTI
SERVICE AND DRIVEWAY LOCATIONS
ARE APPROXIMATE. ANY CHANGES WILL
BE AT THE PURCHASERS EXPENSE. in the area named **ANGLE VALE** PURCHASER: PT CT 6250/26 **DISCLAIMER: PRELIMINARY** Please note that this site plan is intended for visual purposes only, additional survey work will be required prior to commencing any design or construction on the site. STREET DRIVEWAY 26°17'40' 26°17'40" ₹8> 10.00 ထ (3.50) ထ 8 EASEMENT (3.50) 26°17'40" 116°17'40" 33.00 42 800 2013 330m<sup>2</sup> **LEGEND** 47.51TK TOP KERB LEVEL INVERT LEVEL 48.12IL SEWER IP POTABLE WATER CONNECTION ELECTRICAL LEAD IN 10.00 SAPN CONNECTION ₹8.05 ₹,70 206°17'40" TELSTRA / NBN PIT LIGHT POLE STORMWATER OUTLET 43 SIGN SIDE ENTRY PIT (SEP) FOOTPATH 2 8 12 16 20 COMMON SERVICE TRENCH DOMESTIC STORMWATER **ALEXANDER SYMONDS** 1:200 PH 8130 1666 DISCLAIMER: DATA SHOWN HEREON IS DESIGN INFORMATION AND SHOULD BE CONFIRMED ORIGINAL SHEET SIZE A4

## SERVICE AND DRIVEWAY LOCATIONS ARE APPROXIMATE. ANY CHANGES WILL BE AT THE PURCHASERS EXPENSE. PURCHASER:

### ALLOTMENT 2014 in DEV. NO. 292/D029/20

in the area named

**ANGLE VALE** PT CT 6250/26

#### **DISCLAIMER:**

**ALEXANDER SYMONDS** 

PH 8130 1666

1:200

Please note that this site plan is intended for visual purposes only, additional survey work will be required prior to commencing any design or



