DISCLAIMER:

Please note that this site plan is intended for visual purposes only, additional survey work will be required prior to commencing any design or construction on the site.

ALLOTMENT 3068 in DEV. NO. 145/D028/20

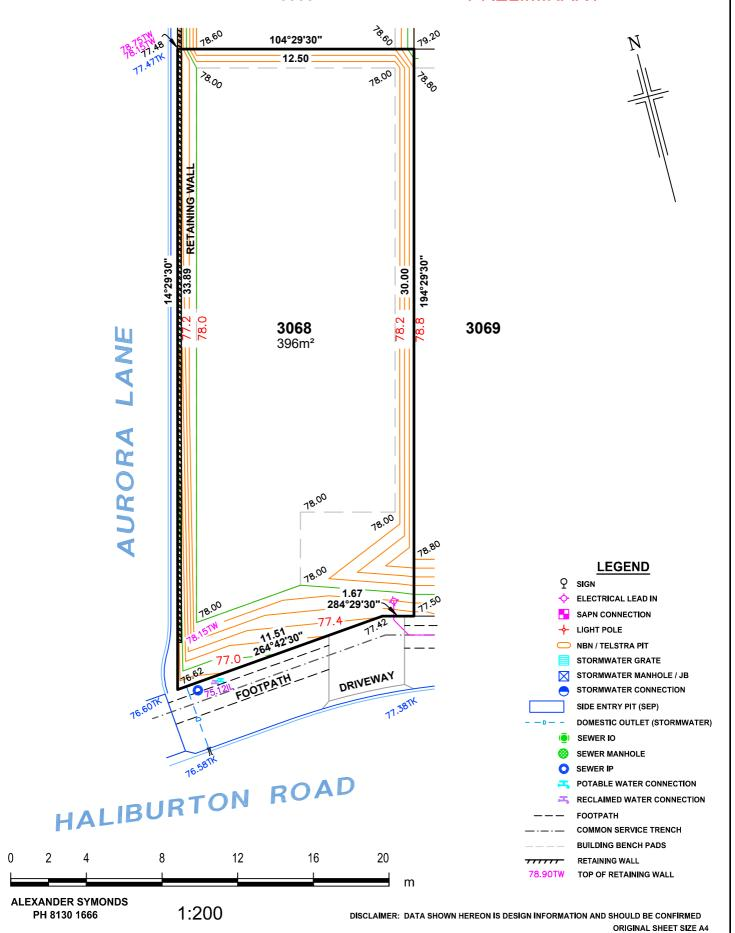
in the area named

SEAFORD HEIGHTS

CT --/---

3058

PRELIMINARY



ALLOTMENT 3069 in DEV. NO. 145/D028/20

in the area named

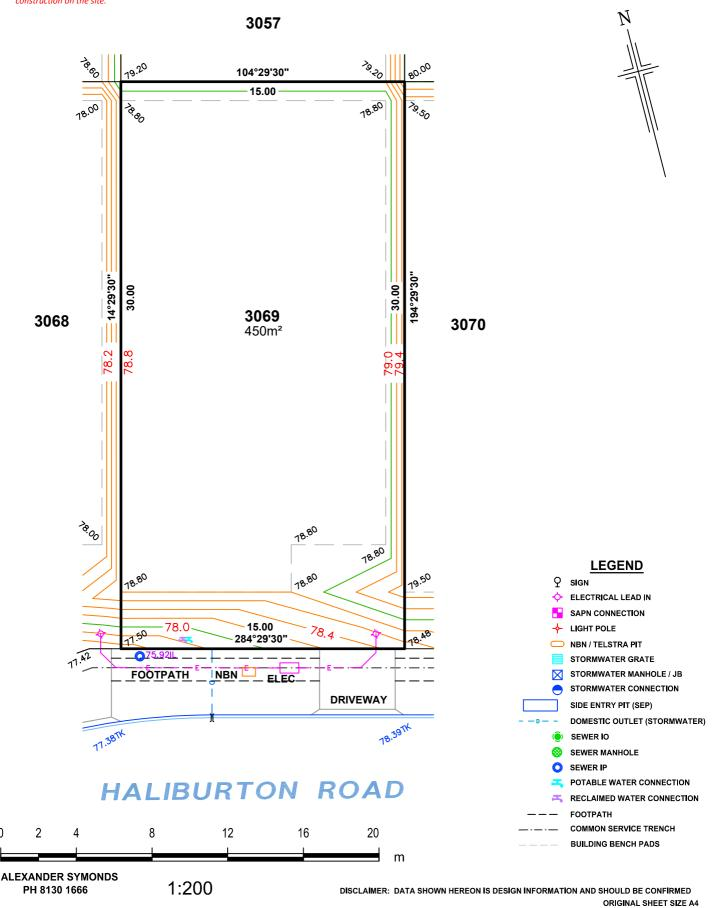
SEAFORD HEIGHTS

CT --/---

PRELIMINARY

DISCLAIMER:

Please note that this site plan is intended for visual purposes only, additional survey work will be required prior to commencing any design or construction on the site.



SERVICE AND DRIVEWAY LOCATIONS ARE APPROXIMATE. ANY CHANGES WILL BE AT THE PURCHASERS EXPENSE. PURCHASER

ALLOTMENT 3070 in DEV. NO. 145/D028/20

in the area named

SEAFORD HEIGHTS

CT --/---

PRELIMINARY

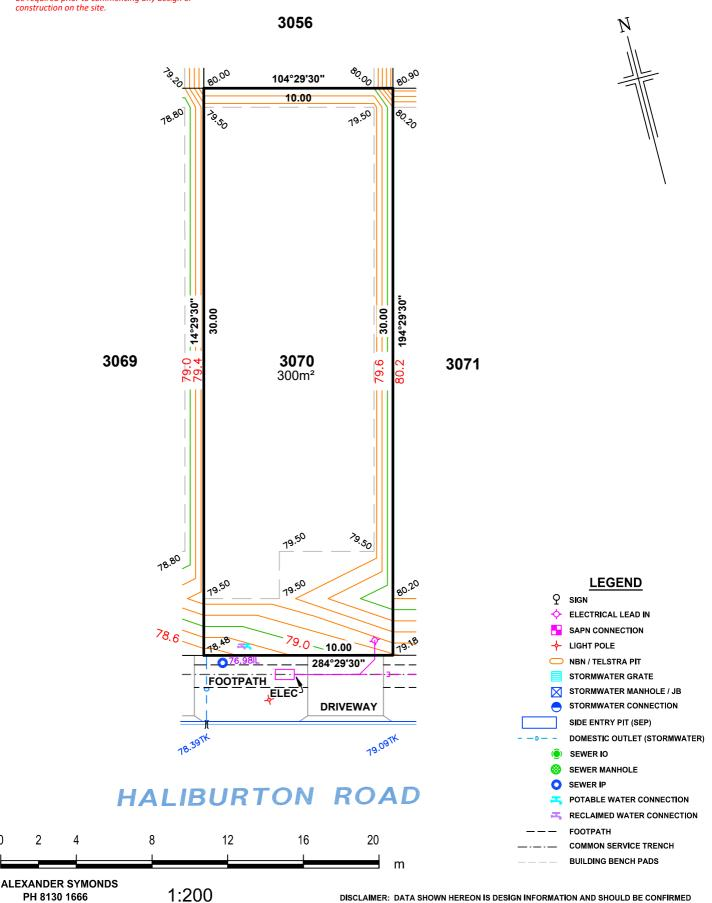
DISCLAIMER: DATA SHOWN HEREON IS DESIGN INFORMATION AND SHOULD BE CONFIRMED

ORIGINAL SHEET SIZE A4

DISCLAIMER:

PH 8130 1666

Please note that this site plan is intended for visual purposes only, additional survey work will be required prior to commencing any design or



ALLOTMENT 3071 in DEV. NO. 145/D028/20

in the area named

SEAFORD HEIGHTS

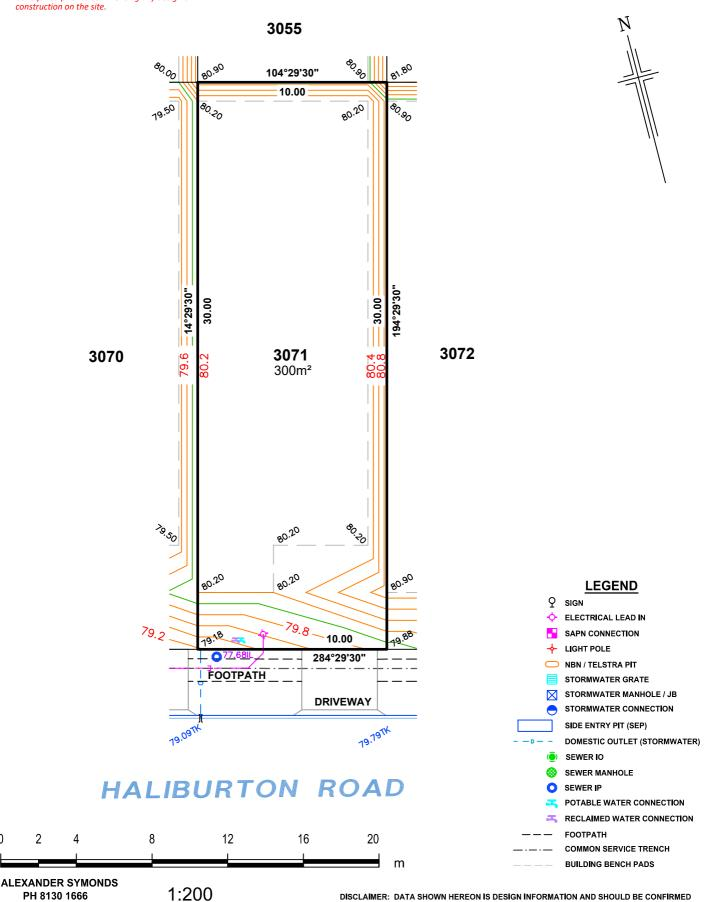
CT --/---

PRELIMINARY

ORIGINAL SHEET SIZE A4

DISCLAIMER:

Please note that this site plan is intended for visual purposes only, additional survey work will be required prior to commencing any design or construction on the site



ALLOTMENT 3072 in DEV. NO. 145/D028/20 in the area named

SEAFORD HEIGHTS

CT --/---

PRELIMINARY

DISCLAIMER: DATA SHOWN HEREON IS DESIGN INFORMATION AND SHOULD BE CONFIRMED

ORIGINAL SHEET SIZE A4

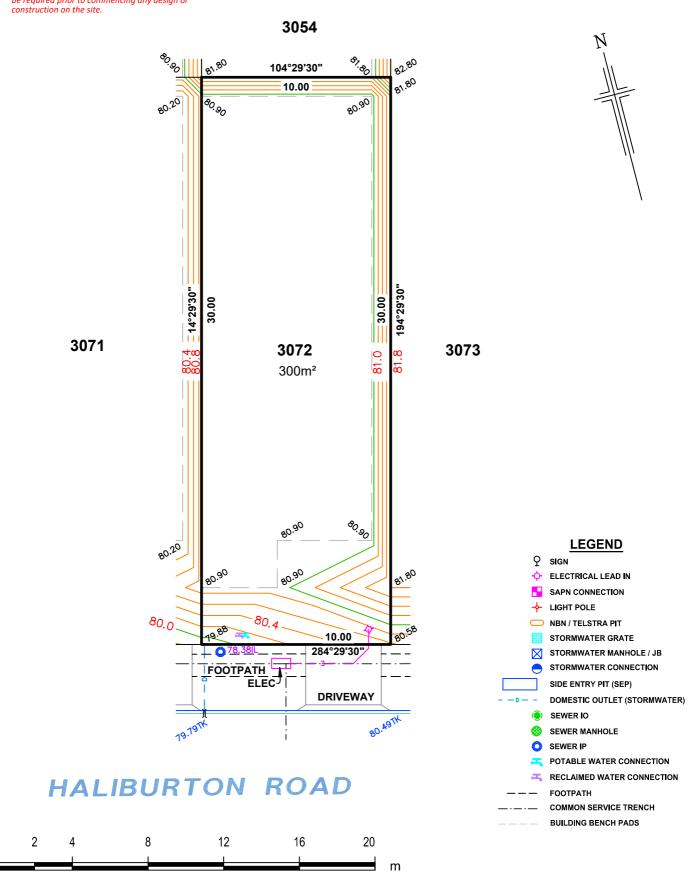
DISCLAIMER:

ALEXANDER SYMONDS

PH 8130 1666

1:200

Please note that this site plan is intended for visual purposes only, additional survey work will be required prior to commencing any design or construction on the site



ALLOTMENT 3081 in DEV. NO. 145/D028/20 in the area named

SEAFORD HEIGHTS

CT --/---

PRELIMINARY

ORIGINAL SHEET SIZE A4

DISCLAIMER:

Please note that this site plan is intended for visual purposes only, additional survey work will be required prior to commencing any design or construction on the site

construction on the site. HALIBURTON ROAD 19.52TK **DRIVEWAY ELEC NBN** 78.10IL 104°29'30" 19.60 80.AE 12.50 19.80 19.80 19.00 19.80 14°29'30" 3082 3081 3080 375m² **LEGEND** 0 80. 8 Q sign ELECTRICAL LEAD IN SAPN CONNECTION ↓ LIGHT POLE NBN / TELSTRA PIT STORMWATER GRATE STORMWATER MANHOLE / JB STORMWATER CONNECTION SIDE ENTRY PIT (SEP) DOMESTIC OUTLET (STORMWATER) >_{9.80} 3º00 19.80 SEWER IO 12.50 SEWER MANHOLE 284°29'30" SEWER IP POTABLE WATER CONNECTION RECLAIMED WATER CONNECTION FOOTPATH COMMON SERVICE TRENCH 2 8 12 16 20 **BUILDING BENCH PADS ALEXANDER SYMONDS** 1:200 PH 8130 1666 DISCLAIMER: DATA SHOWN HEREON IS DESIGN INFORMATION AND SHOULD BE CONFIRMED

ALLOTMENT 3082 in DEV. NO. 145/D028/20 in the area named

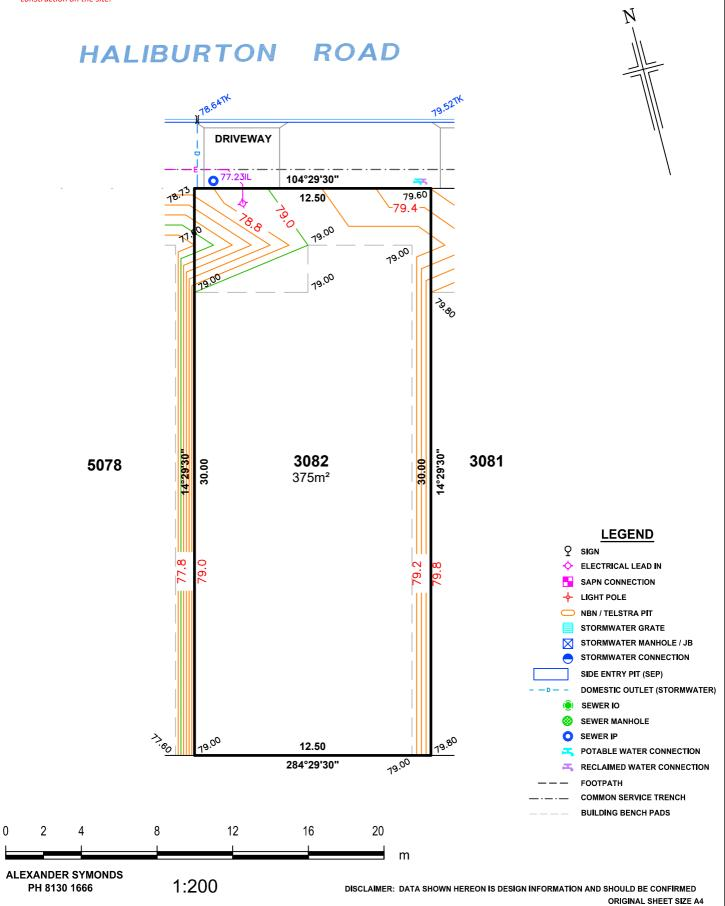
SEAFORD HEIGHTS

CT --/---

PRELIMINARY

DISCLAIMER:

Please note that this site plan is intended for visual purposes only, additional survey work will be required prior to commencing any design or construction on the site.



ALLOTMENT 3084 in DEV. NO. 145/D028/20 in the area named

SEAFORD HEIGHTS

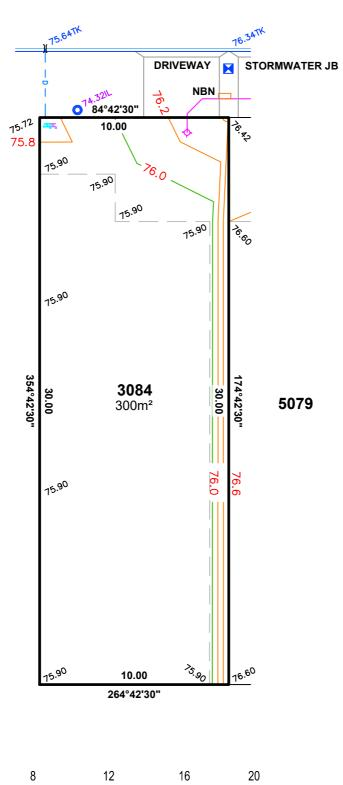
CT --/---

PRELIMINARY

DISCLAIMER:

Please note that this site plan is intended for visual purposes only, additional survey work will be required prior to commencing any design or construction on the site.

HALIBURTON ROAD





2 **ALEXANDER SYMONDS** 1:200 PH 8130 1666

DISCLAIMER: DATA SHOWN HEREON IS DESIGN INFORMATION AND SHOULD BE CONFIRMED ORIGINAL SHEET SIZE A4

Q sign

SEWER IO

SEWER IP

FOOTPATH

BUILDING BENCH PADS

DISCLAIMER:

Please note that this site plan is intended for visual purposes only, additional survey work will be required prior to commencing any design or construction on the site.

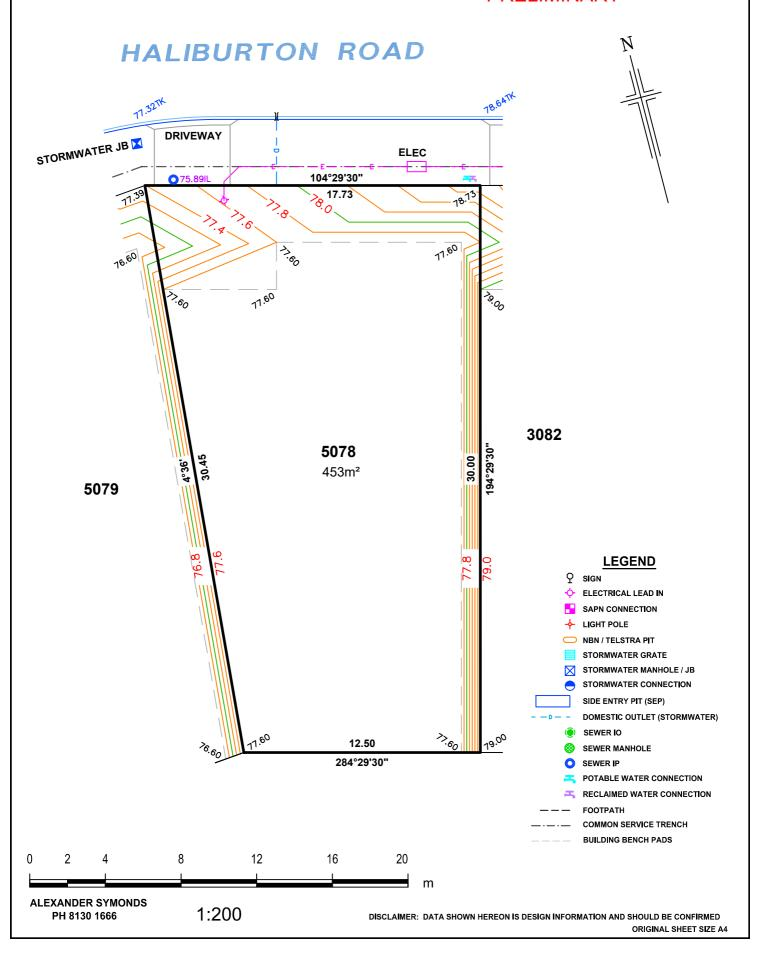
ALLOTMENT 5078 in DEV. NO. 145/D028/20

in the area named

SEAFORD HEIGHTS

CT --/---

PRELIMINARY



ALLOTMENT 5079 in DEV. NO. 145/D028/20 in the area named

SEAFORD HEIGHTS

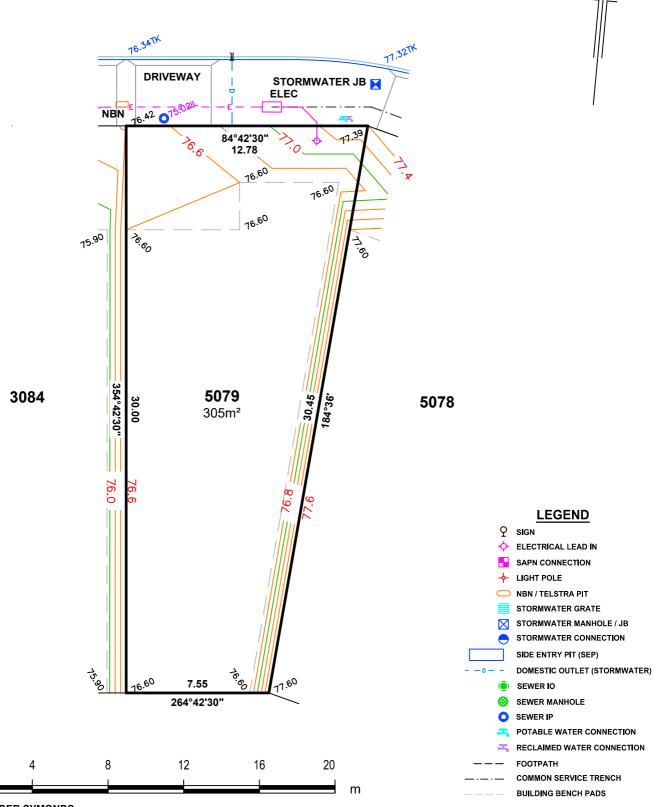
CT --/---

PRELIMINARY

DISCLAIMER:

Please note that this site plan is intended for visual purposes only, additional survey work will be required prior to commencing any design or construction on the site.

HALIBURTON ROAD



2