

ORIGINAL SHEET SIZE A4

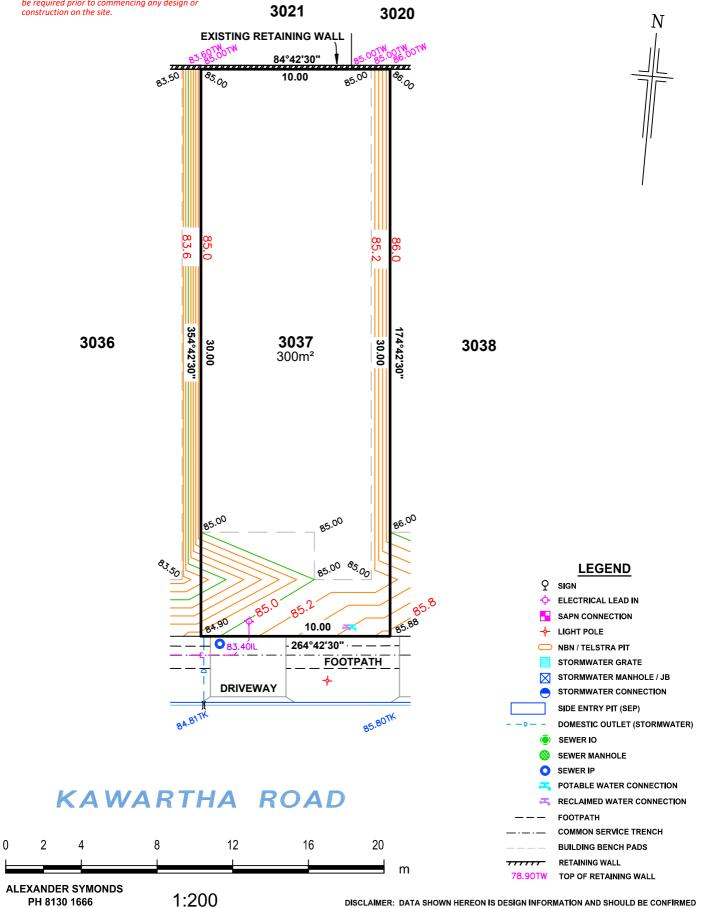
IMPORTANT
SERVICE AND DRIVEWAY LOCATIONS
ARE APPROXIMATE. ANY CHANGES WILL
BE AT THE PURCHASERS EXPENSE.
PURCHASER:
PURCHASER:
DATE:

Please note that this site plan is intended for visual purposes only, additional survey work will be required prior to commencing any design or construction on the site.

### ALLOTMENT 3037 in DEV. NO. 145/D028/20 in the area named

#### SEAFORD HEIGHTS

CT ---/----

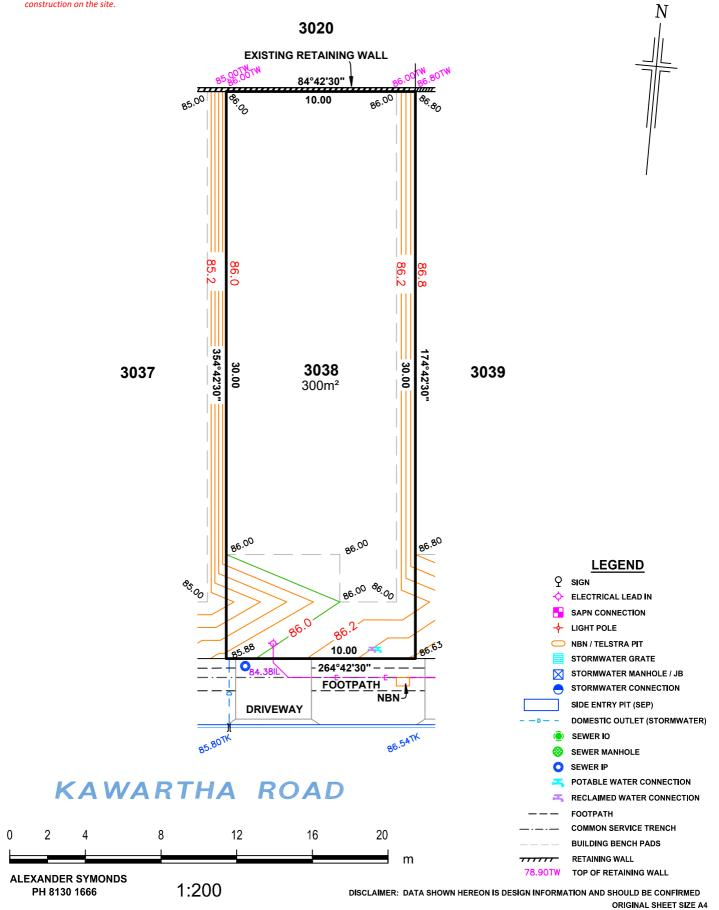


IMPORTANT
SERVICE AND DRIVEWAY LOCATIONS
ARE APPROXIMATE. ANY CHANGES WILI
BE AT THE PURCHASERS EXPENSE.
PURCHASER:
PURCHASER:
DATE:

Please note that this site plan is intended for visual purposes only, additional survey work will be required prior to commencing any design or construction on the site.

### ALLOTMENT 3038 in DEV. NO. 145/D028/20 in the area named SEAFORD HEIGHTS

CT ---/----



	IMPORTANT
SERVICE AND	DRIVEWAY LOCATIONS
ARE APPROXI	MATE. ANY CHANGES WILL
BE AT THE PU	RCHASERS EXPENSE.
PURCHASER:_	
PURCHASER:_	
DATE:	

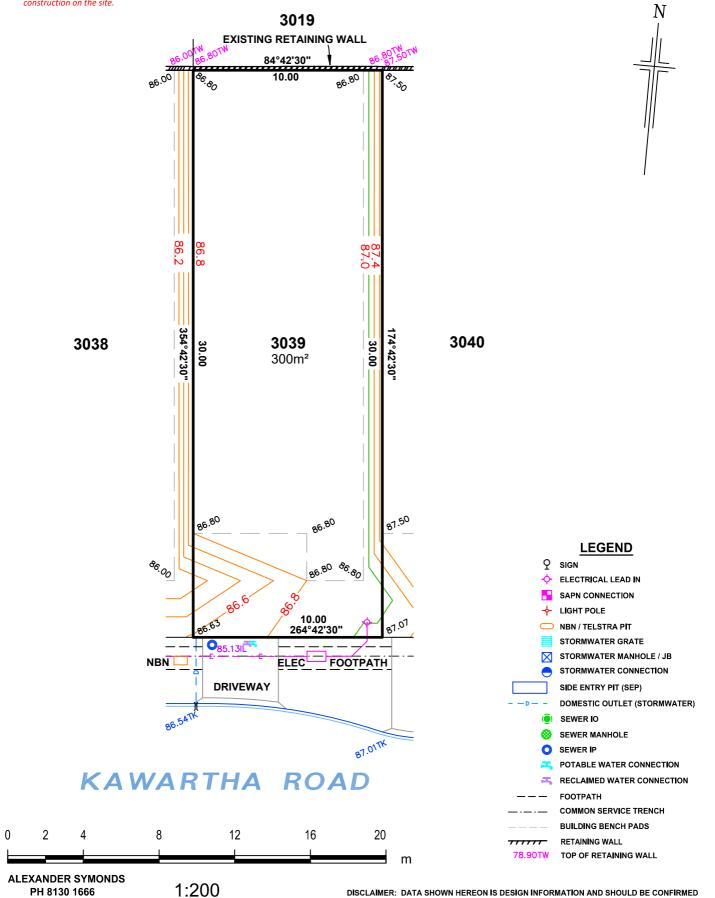
Please note that this site plan is intended for visual purposes only, additional survey work will be required prior to commencing any design or construction on the site.

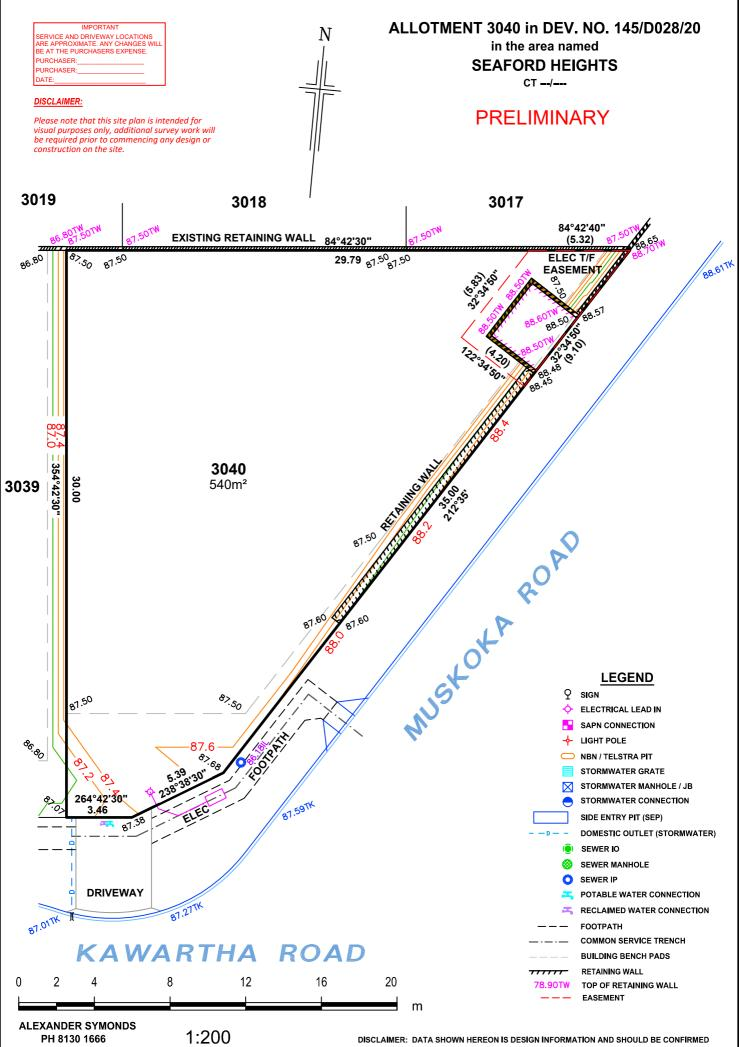
### ALLOTMENT 3039 in DEV. NO. 145/D028/20 in the area named SEAFORD HEIGHTS

CT --/----

# PRELIMINARY

ORIGINAL SHEET SIZE A4





ORIGINAL SHEET SIZE A4

IMPORTANT
SERVICE AND DRIVEWAY LOCATIONS
ARE APPROXIMATE. ANY CHANGES WIL
BE AT THE PURCHASERS EXPENSE.
PURCHASER:
PURCHASER:
DATE

0

2

PH 8130 1666

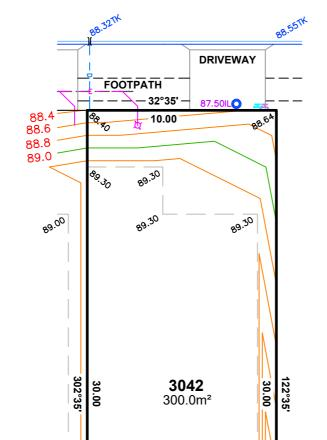
4

Please note that this site plan is intended for visual purposes only, additional survey work will be required prior to commencing any design or construction on the site.

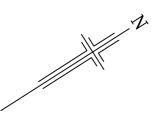
### ALLOTMENT 3042 in DEV. NO. 145/D028/20 in the area named **SEAFORD HEIGHTS**

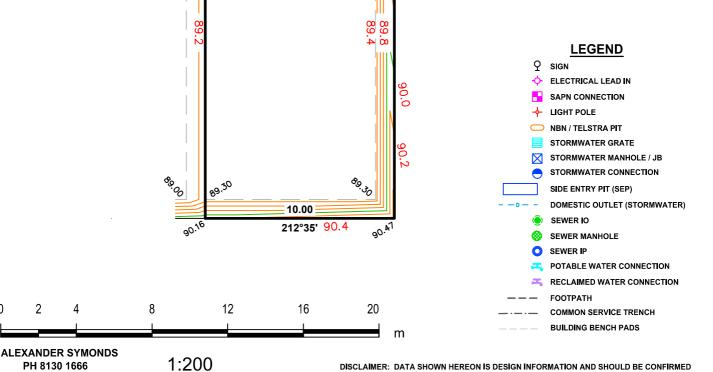
CT ---/----

# PRELIMINARY



MUSKOKA ROAD





ORIGINAL SHEET SIZE A4

IMPORTANT
SERVICE AND DRIVEWAY LOCATIONS
ARE APPROXIMATE. ANY CHANGES WIL
BE AT THE PURCHASERS EXPENSE.
PURCHASER:
PURCHASER:
DATE

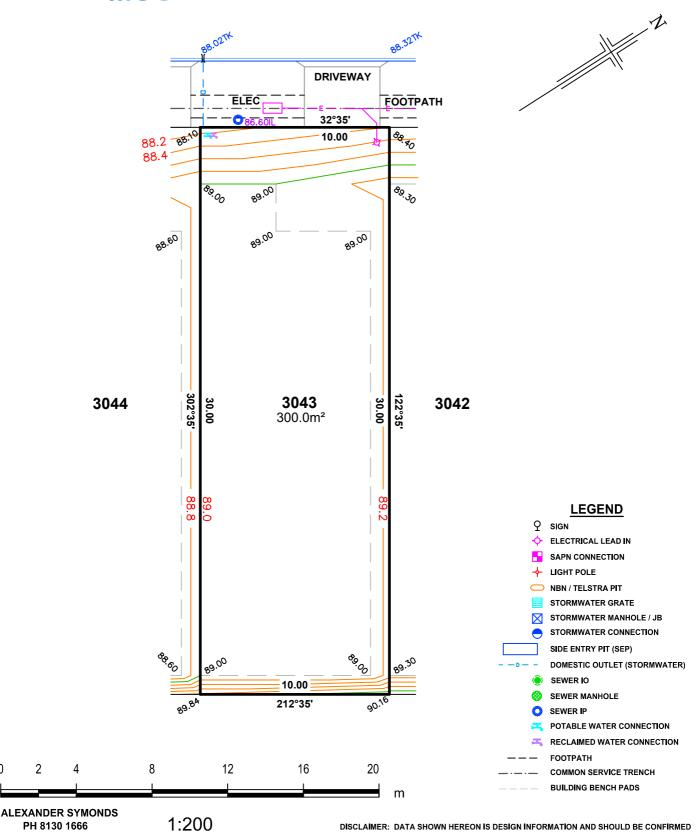
0

Please note that this site plan is intended for visual purposes only, additional survey work will be required prior to commencing any design or construction on the site. ALLOTMENT 3043 in DEV. NO. 145/D028/20 in the area named SEAFORD HEIGHTS

СТ ---/----

# PRELIMINARY

# MUSKOKA ROAD

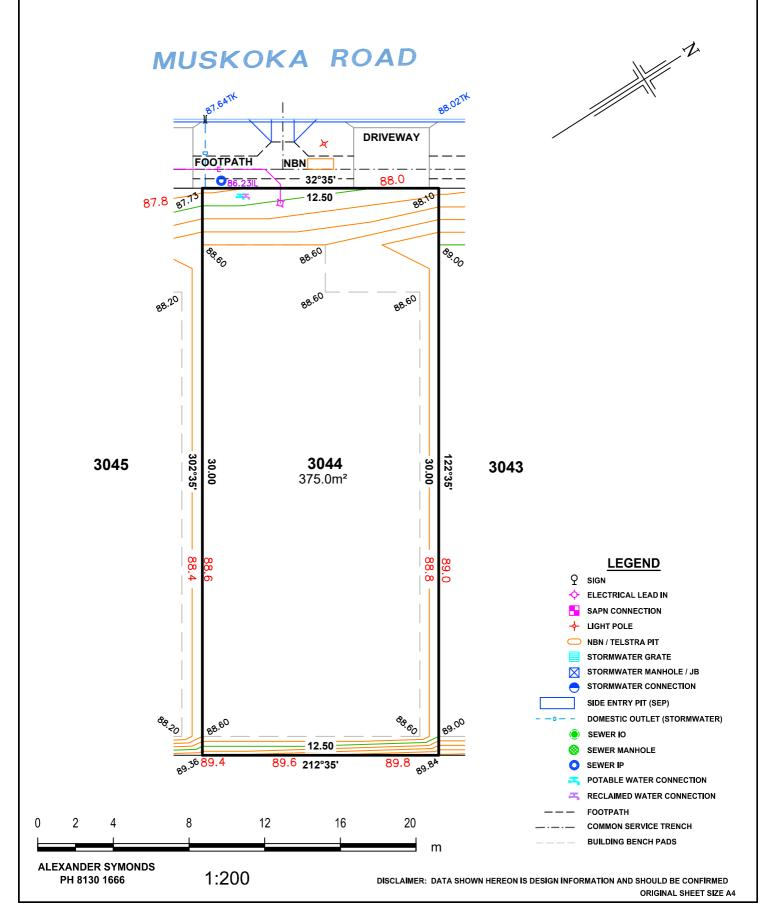


ORIGINAL SHEET SIZE A4

IMPORTANT
SERVICE AND DRIVEWAY LOCATIONS
ARE APPROXIMATE. ANY CHANGES WILI
BE AT THE PURCHASERS EXPENSE.
PURCHASER:
PURCHASER:
DATE

Please note that this site plan is intended for visual purposes only, additional survey work will be required prior to commencing any design or construction on the site. ALLOTMENT 3044 in DEV. NO. 145/D028/20 in the area named SEAFORD HEIGHTS

CT --/----

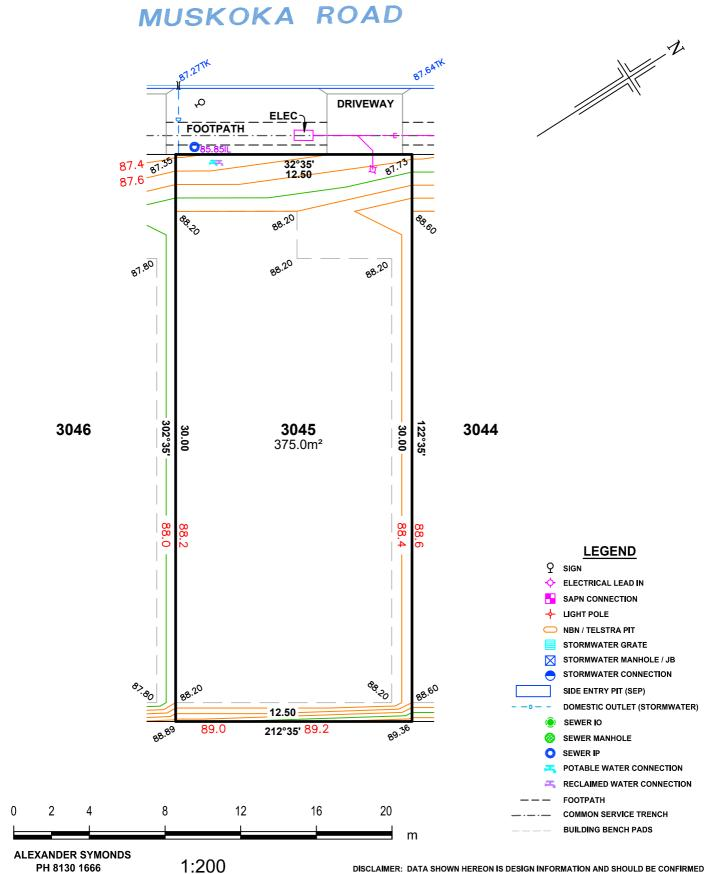


IMPORTANT
SERVICE AND DRIVEWAY LOCATIONS
ARE APPROXIMATE. ANY CHANGES WIL
BE AT THE PURCHASERS EXPENSE.
PURCHASER:
PURCHASER:
DATE

Please note that this site plan is intended for visual purposes only, additional survey work will be required prior to commencing any design or construction on the site.

### ALLOTMENT 3045 in DEV. NO. 145/D028/20 in the area named SEAFORD HEIGHTS

CT ---/----



ORIGINAL SHEET SIZE A4

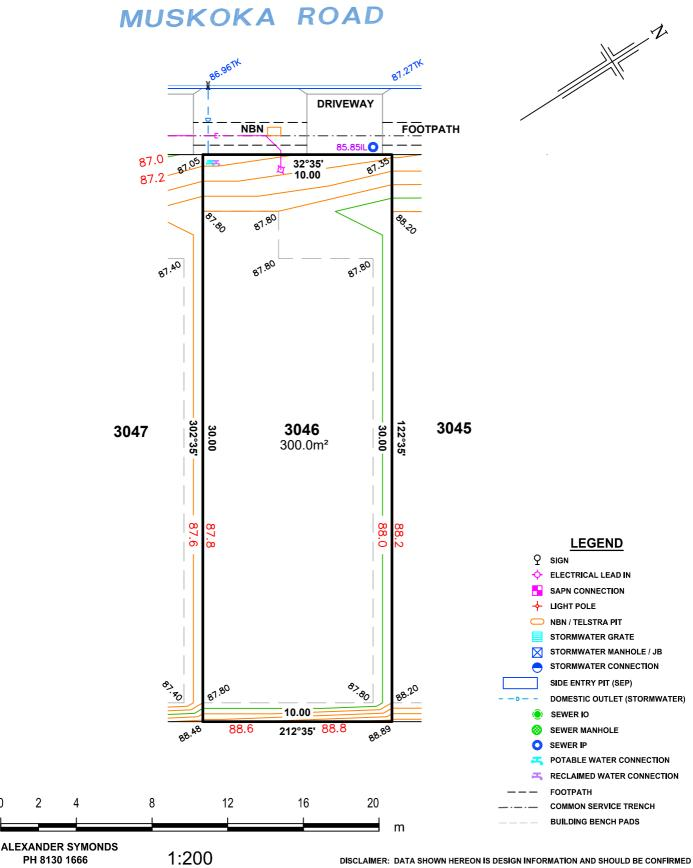
IMPORTANT
SERVICE AND DRIVEWAY LOCATIONS
ARE APPROXIMATE. ANY CHANGES WIL
BE AT THE PURCHASERS EXPENSE.
PURCHASER:
PURCHASER:
DATE

0

Please note that this site plan is intended for visual purposes only, additional survey work will be required prior to commencing any design or construction on the site.

### ALLOTMENT 3046 in DEV. NO. 145/D028/20 in the area named SEAFORD HEIGHTS

CT --/----



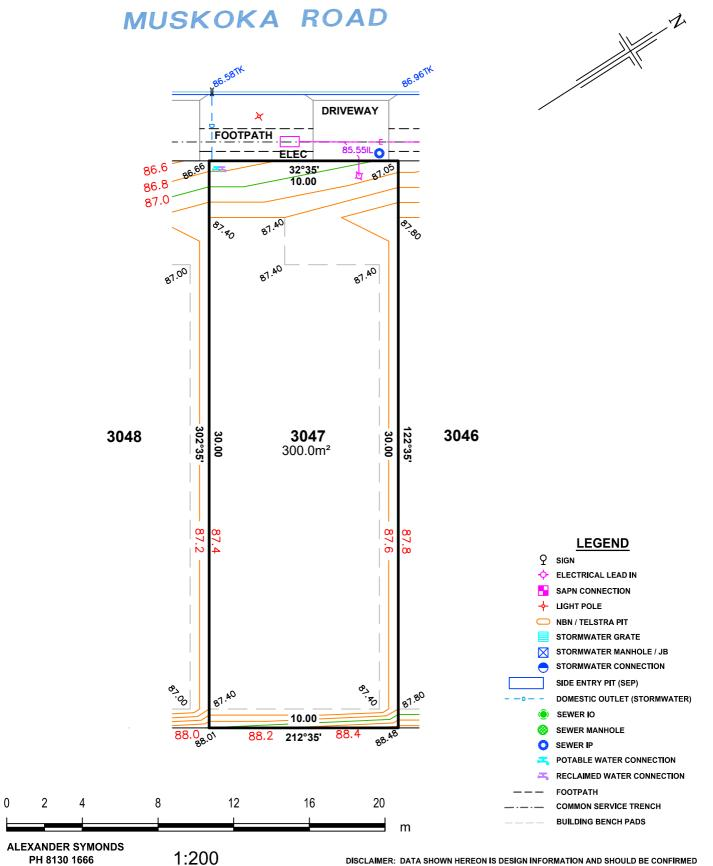
ORIGINAL SHEET SIZE A4

IMPORTANT
SERVICE AND DRIVEWAY LOCATIONS
ARE APPROXIMATE. ANY CHANGES WIL
BE AT THE PURCHASERS EXPENSE.
PURCHASER:
PURCHASER:
DATE

Please note that this site plan is intended for visual purposes only, additional survey work will be required prior to commencing any design or construction on the site.

### ALLOTMENT 3047 in DEV. NO. 145/D028/20 in the area named SEAFORD HEIGHTS

CT ---/----

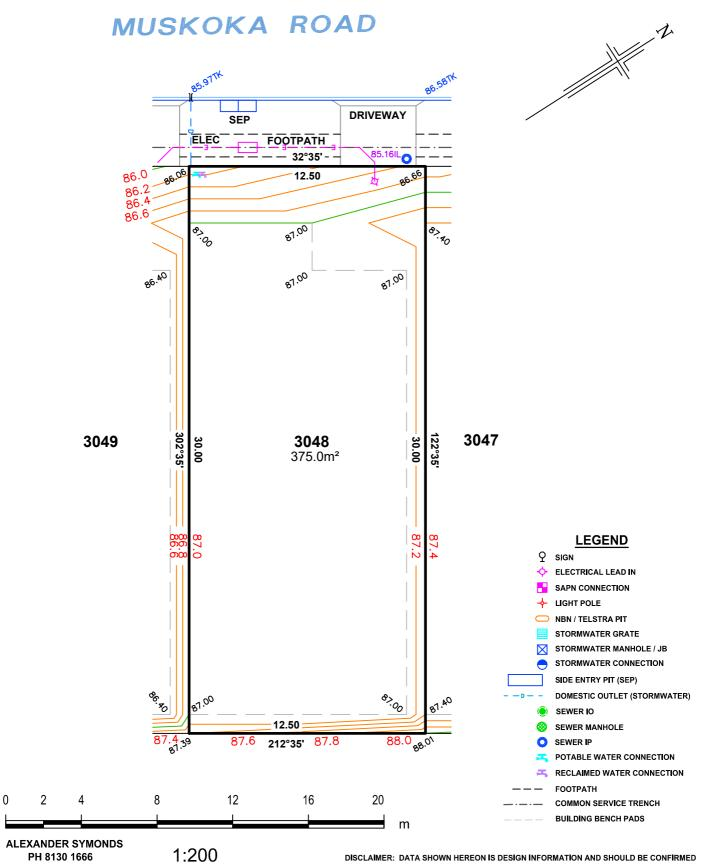


ORIGINAL SHEET SIZE A4

IMPORTANT
SERVICE AND DRIVEWAY LOCATIONS
ARE APPROXIMATE. ANY CHANGES WIL
BE AT THE PURCHASERS EXPENSE.
PURCHASER:
PURCHASER:
DATE

Please note that this site plan is intended for visual purposes only, additional survey work will be required prior to commencing any design or construction on the site. ALLOTMENT 3048 in DEV. NO. 145/D028/20 in the area named SEAFORD HEIGHTS

CT ---/----



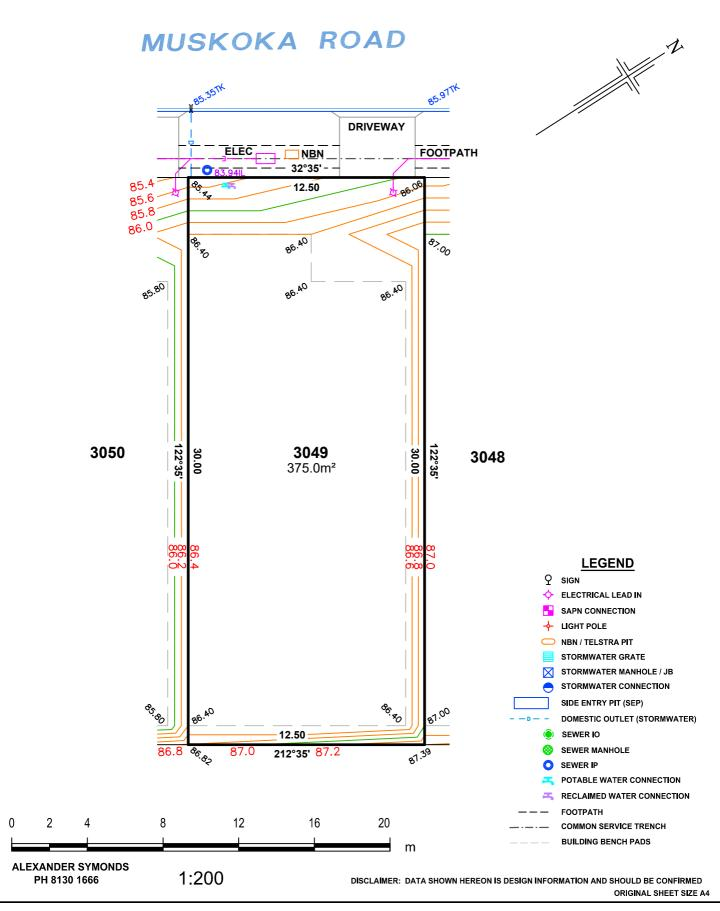
ORIGINAL SHEET SIZE A4

IMPORTANT
SERVICE AND DRIVEWAY LOCATIONS
ARE APPROXIMATE. ANY CHANGES WIL
BE AT THE PURCHASERS EXPENSE.
PURCHASER:
PURCHASER:
DATE

Please note that this site plan is intended for visual purposes only, additional survey work will be required prior to commencing any design or construction on the site.

### ALLOTMENT 3049 in DEV. NO. 145/D028/20 in the area named SEAFORD HEIGHTS

CT ---/----

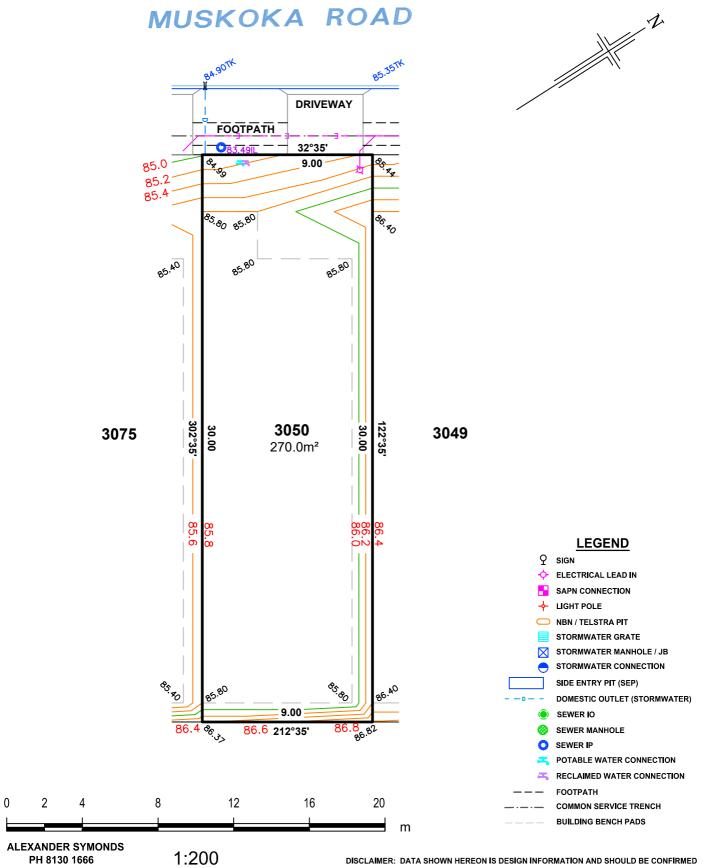


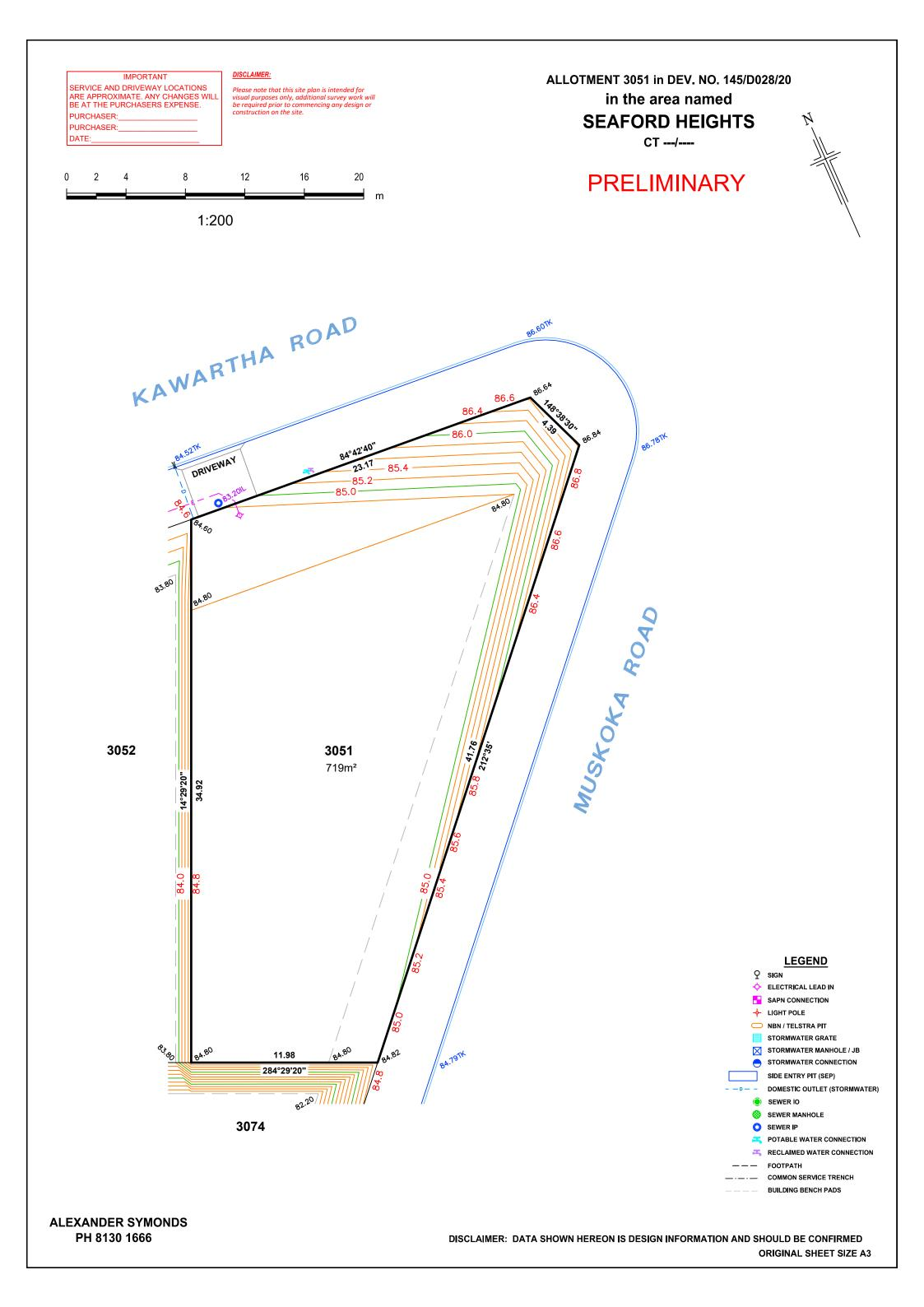
IMPORTANT
SERVICE AND DRIVEWAY LOCATIONS
ARE APPROXIMATE. ANY CHANGES WIL
BE AT THE PURCHASERS EXPENSE.
PURCHASER:
PURCHASER:
DATE

Please note that this site plan is intended for visual purposes only, additional survey work will be required prior to commencing any design or construction on the site.

### ALLOTMENT 3050 in DEV. NO. 145/D028/20 in the area named SEAFORD HEIGHTS

CT ---/----





SERVICE AND DRIVEWAY LOCATIONS ARE APPROXIMATE. ANY CHANGES WILL BE AT THE PURCHASERS EXPENSE. PURCHASER: PURCHASER

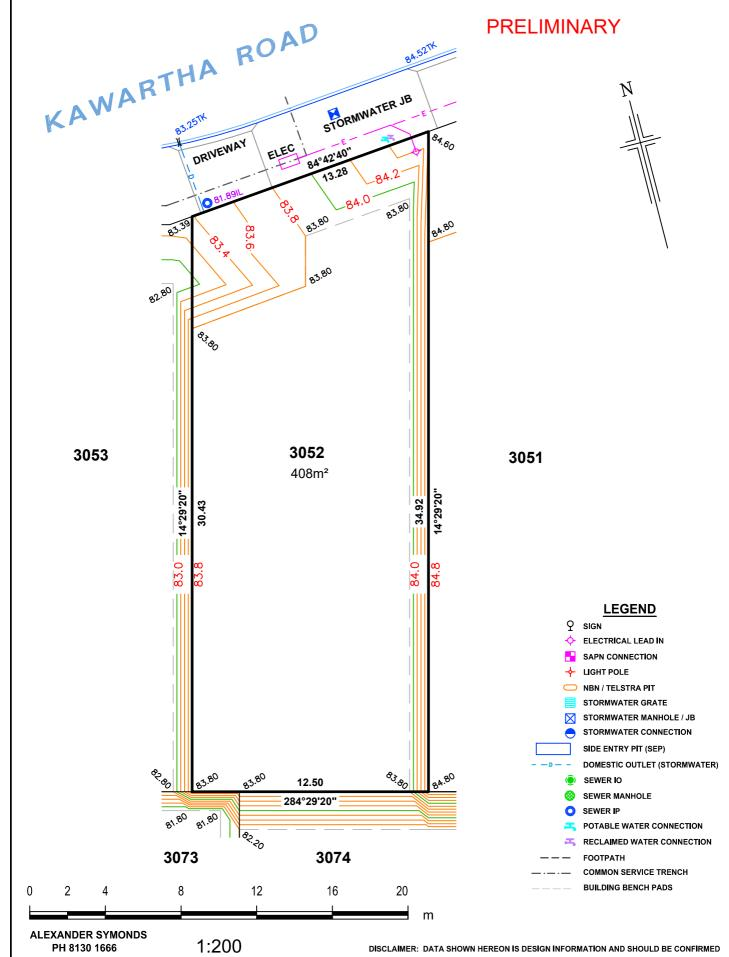
DATE

Please note that this site plan is intended for visual purposes only, additional survey work will be required prior to commencing any design or construction on the site.

### ALLOTMENT 3052 in DEV. NO. 145/D028/20 in the area named

**SEAFORD HEIGHTS** 

СТ ---/----



ORIGINAL SHEET SIZE A4